## Contacts:



## **Buckinghamshire County Council**

Rights of Way Group, County Hall, Aylesbury HP20 1UY Tel: 01296 382717

## The National Trails Office

Countryside Service, Department of Leisure and Arts, Holton, Oxford. OX33 1QQ. Tel: 01865 810224 Hertfordshire County Council Countryside Management Service, County Hall,

Hertfordshire. SG13 8DQ. Tel: 01438 737321

For information on the Icknield Way through other counties please contact: East Anglian Trails, Pip's Peace Kenton, Stowmarket, Suffolk. IP14 6JS.

Rights of Way Group is responsible for 3300kms of rights of way throughout Buckinghamshire and maintaining them so that they are easy to use by the public, clearing obstructions and resurfacing where necessary. We aim to improve access by replacing or supplementing stiles with pedestrian or kissing gates wherever possible.

www.buckscc.gov.uk/rights\_of\_way e-mail: row@buckscc.gov.uk






Based on the Ordnance Survey mapping with the permission of the Controller of Her Majesty's Stationery Office © Crown copyright. Unauthorised reproductions infringes Crown copyright and may lead to prosecution or civil proceedings Buckinghamshire County Council Licence number LA 076481/2003

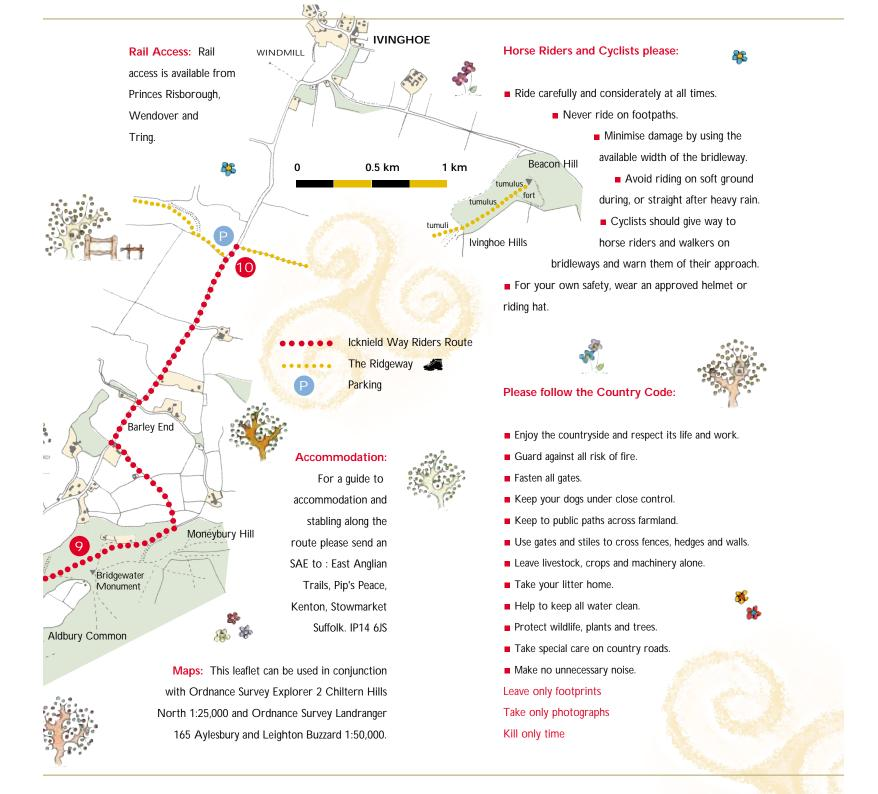
Printed on recycled paper

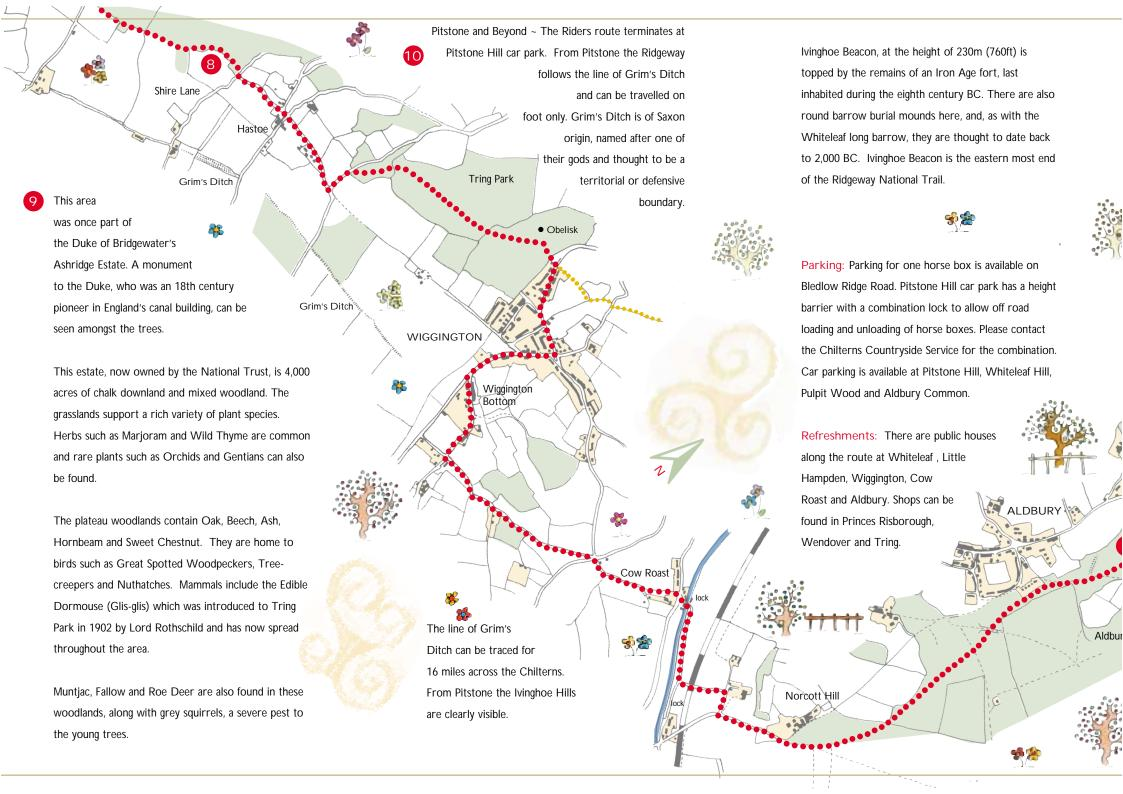
Design by communications design team 01296 382717Buckinghamshire County Council. a non-profit service 8r. August 2003

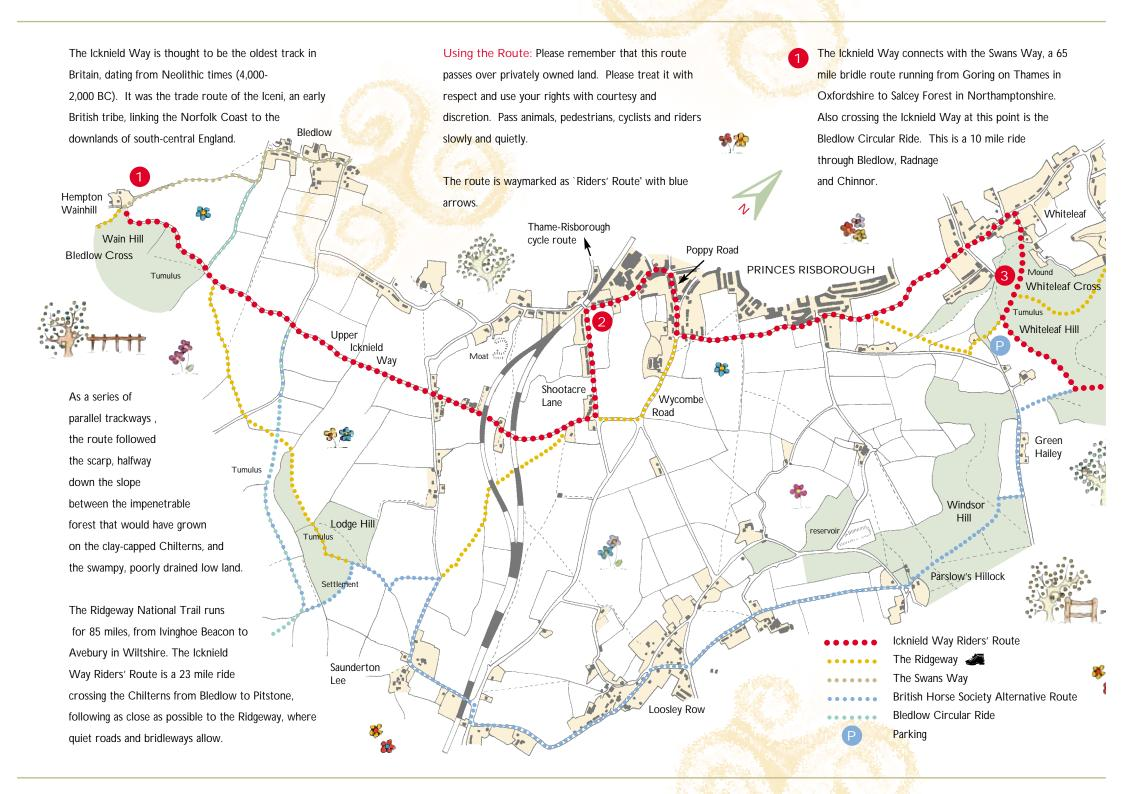


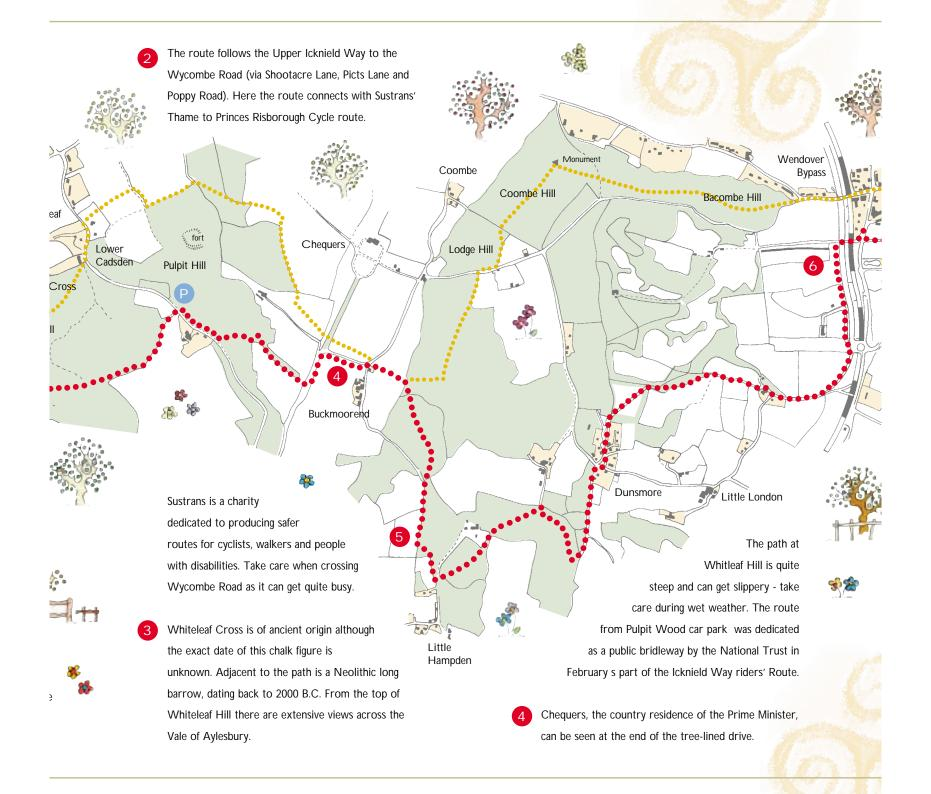
Planning and Environment Rights of Way Group

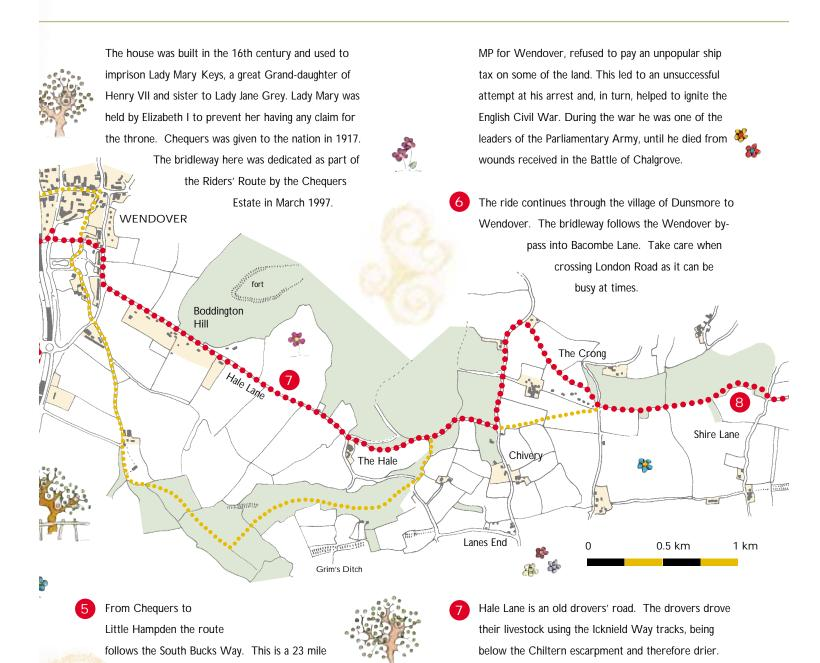












Near the Crong the route re-joins the Ridgeway to

boundary.

Shire Lane. This is the Buckinghamshire/Hertfordshire

linear walk from Coombe Hill near Wendover to the Grand Union Canal at Denham. Great and Little

Hampden parish was part of the Hampden family

estate from Saxon times. In 1641 John Hampden, the